





PHASED STRATA APPLICATION FORM

Bylaw No. 404, Subdivision and Development Standards Bylaw, 2014

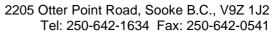
APPLICATION FOR (check box): FORM P APPROVAL FORM P AMENDMENT PHASED STRATA PLAN APPROVAL	_	·		
DESCRIPTION OF PROPERTY				
Civic Address:				
Legal Description: Lot Block Section	_ Plan	_ Except		
Property Size:				
Existing Use:	Proposed Use (# of new lots)		
APPLICANT'S CONTACT INFORMATION -	Please print clearl	у		
Check if APPLICANT is the sole OWN	ER, if not, complete	Owner's Authorizatio	n Form	
Name				
Mailing Address	City	Province	Postal Code	
Email Tel	С	ell	Fax	
WASTE MANAGEMENT ACT: I, the applicant and/or owner, represent and warrant to the District of Sooke, knowing that the District of Sooke relies on this representation and warranty, that the property covered by this application has never, to the best of my knowledge having made due and diligent inquiry, been used for any purpose such that a site profile is required to be submitted under the British Columbia Waste Management Act and that the property is not contaminated or polluted in any way that would make it unlawful, unsafe or unsuited for the purpose for which it is to be used, including within the meaning of the British Columbia Waste Management Act. I have read and agree to the above paragraph (initial)				
WAIVER AND INDEMNITY: I, the applicant and/or owner, assume all risks incidental to this application and agree to release, save harmless and indemnify the District of Sooke and its officials, agents, servants and representatives, from and against all claims, actions, costs, expenses and demands with respect to the death, injury, loss or damage to persons or property arising out of or in connection with this application. I agree to conform to all applicable bylaws. I understand that no warranty is implied for the approval of this application and that this waiver and indemnity is binding on me, my heirs, executors and assigns. I have read and agree to the above paragraph (initial)				



PROPERTY DETAILS

watercourse is present;

Current Zoning: Current OCP Designation:	
Adjacent Land Uses: N S E W	
Within 30m of watercourse (stream, lake, wetland, etc?) or top of ravine bank?	
Within 15m of the high water mark of Sooke Harbour or Basin?	
Proposed Road Access:	
Proposed Water Supply Method:	
Proposed Sewage Disposal Method:	
Proposed Storm Drainage Method:	
Approximate Commencement Date of Proposed Project:	
	_
APPLICATION CHECKLIST	
ALL LICATION CHECKLIST	
LIST OF REQUIRED ITEMS FOR ALL APPLICATIONS	
1. Title Search	
Provision of current (within 30 days) Certificate of Title as well as copies of all non-financial charges.	
2. Paper Prints of Proposed Layout	
An application for Preliminary Layout Assessment shall be accompanied by two paper	
copies and one digital PDF drawing of a sketch plan showing the following information:	
☐ Legal description of the property(ies);	
☐ Heavy or bold outline of the parcels included in application;	
☐ The present use and location of all existing/proposed buildings and structures on the	
property(ies) showing measurements to the existing and proposed lot lines;	
The location, dimensions, area and boundaries of both the existing parcels and proposed parcels;	
☐ A number assigned to each proposed strata lot;	
Identification of Common Property and Limited Common Property;	
Existing street and road names;	
☐ The location and dimensions of any highway, public access, road, lane, walkway, trail	
or park existing on or reasonably adjacent to the parcels included in the application; Location and dimensions of any private access routes;	
☐ Plan of any proposed park, trail and open space;	
☐ The location and names of any bodies of water;	
☐ The location and names of any water courses within or adjacent to the land to be	
subdivided.	
The location, dimensions and plan numbers of any registered rights-of-way or easements existing on or adjacent to the lands under application;	
Plan must show location of the top of bank, leave strip and watercourse locations if	

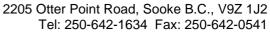






ADDITIONAL REQUIREMENTS FOR PHASED STRATA	
3. Fees as per Schedule 2 of Bylaw 404	
 Plan must show the location of any significant natural features, environmentally sensitive areas, floodplain, unstable soils, high water table areas; Plan must show the location of any hazard areas, steep slopes and any areas subject to flooding; Topographic plan with 2 meter contour intervals as required; Contour plan at 5 meter intervals where the grade is greater than 10%; The location and size of septic disposal fields; The location of potable wells; 	t

ADDITIONAL REQUIREMENTS FOR PHASED STRATA
FORM P REQUIREMENTS FOR PHASED STRATA DEVELOPMENT:
 Initial Form P Application Requirements: One (1) original and two (2) copies of the Form P signed by the Owner/Developer; Proposed Phasing Plan certified by a BC Land Surveyor; Fee as per Schedule 2 of Bylaw 404.
 2. Form P Amendment Requirements: One (1) signed copy of the Amended Disclosure Statement and Prospectus; One (1) original and two (2) copies of the Amended Form P signed by the Owner/Developer; Proposed Phasing Plan certified by a BC Land Surveyor; Fee as per Schedule 2 of Bylaw 404.
 3. Requirements for the Approval of Each Phase of a Phased Strata: Final plans must be signed by Owner and all charge holders; One (1) reduced copy of the of the Phased Strata Plan; Fee as per Schedule 2 of Bylaw 404




www.sooke.ca



SIGNATURE FOR PHASED STRATA APPLICATION				
I/WE hereby declare that all of the above statements and information contained in the material submitted in support of this application are, to the best of my knowledge, true and correct in all respects.				
DATE	APPLICANT'S SIGNATURE			
THIS APPLICATION IS	MADE WITH MY FULL KNOWLEDGE AND CONSENT			
DATE	REGISTERED OWNER			
DATE	REGISTERED OWNER			
DATE	REGISTERED OWNER			
Where the applicar	nt is not the REGISTERED OWNER, the application			

must be signed by the REGISTERED OWNER. Please note that ALL registered owners must sign the application form.







Owner's Authorization Form

the APPLICANT to		icate of little must	provide written approval to allow	
		, is hereby au	thorized to act as my agent for the	
purpose of		, located at:		
Street Address:				
Legal Description:	Lot Block Secti	ion Plan	Except	
REGISTERED OV	VNER 1			
Name of Register	ed Owner:			
Signature of Regis	stered Owner:			
Date:	Pate: Mailing Address:			
Phone:	Email Add	dress:		
REGISTERED OV	VNER 2			
Name of Register				
Signature of Regis	stered Owner:	-		
Date:	Mailing Ad	Mailing Address:		
Phone:	Email Add	dress:		
REGISTERED OV	VNER 3			
Name of Register				
Signature of Regis	stered Owner:			
Date:	Mailing Ad	ddress:		
Phone:	Email Add	Email Address:		
ı <u> </u>				